McHENRY-LAKE COUNTY SOIL & WATER CONSERVATION DISTRICT



1648 S. Eastwood Dr. Woodstock, Illinois 60098 (815) 338-0444 ext. 3 www.mchenryswcd.org

April 11, 2023

Jim Militello Prime Law Group, LLC 747 S. Eastwood Drive Woodstock, IL 60098

Re: Parcel # 07-04-200-007

Common Location: 17519 Lincoln Road, Harvard, IL 60033

NRI# L23-038-4498 Zoning Change: A2 to A1 CUP

Dear Mr. Militello:

The McHenry-Lake County Soil and Water Conservation District has carefully reviewed your application for a Natural Resource Information Report on the <u>Henri and June Ciugni</u> property as applied for in Report #L23-038-4498. Due to minimal new proposed construction on the site, the SWCD finds that impact to natural resources from the proposed use is minimal for the purposes of the NRI report. A full Natural Resource Information Report will not be necessary, but we would like to highlight a few resources on the property.

Earthwork in or near a wetland requires a permit from the Army Corps of Engineers or the McHenry County Department of Planning & Development. The McHenry County ADID Wetland Inventory indicates the presence of High-Quality Wetland in multiple areas of the parcel and a Wetland in the southwest area of the parcel (see attached ADID Wetland Locations Map). The Natural Resource Conservation Service inventory indicates the presence of Farmed Wetland Pasture in multiple areas of the parcel and Non-inventoried Hydric Soil Wetlands in the southwest area of the (see attached NRCS Wetland Locations Map). It is recommended that a jurisdictional wetland delineation be performed on this parcel before any additional construction occurs. Please contact the Army Corps of Engineers and McHenry County Department of Planning & Development for permit information.

Office maps also indicate the presence of hydric soils in multiple locations of the parcel (see attached Hydric Soil Locations Map). Our wetland inventory is for informational and planning purposes only. Any proposed drainage work, in wet areas, requires a certified wetland delineation. If drainage work is to occur, please contact the Army Corps of Engineers and McHenry County Department of Planning & Development for permit information.

Additionally, the FEMA Flood Insurance Rate Map indicates a 0.2 Percent Annual Chance Floodplain in multiple locations of the parcel (see attached FEMA 100 yr. Floodplain Map). If additional construction is to occur it is recommended that you contact the McHenry County Department of Planning & Development for possible permitting requirements.

This letter fulfills your requirement to notify the SWCD of land use changes as per the Illinois Compiled State Statutes, Chapter 70, Par. 405/1 et seq. Illinois Revised Statutes, Ch. 5, Par 106 et seq. and the McHenry County Stormwater Ordinance. If you have any questions concerning this letter, feel free to call our office.

Sincerely,

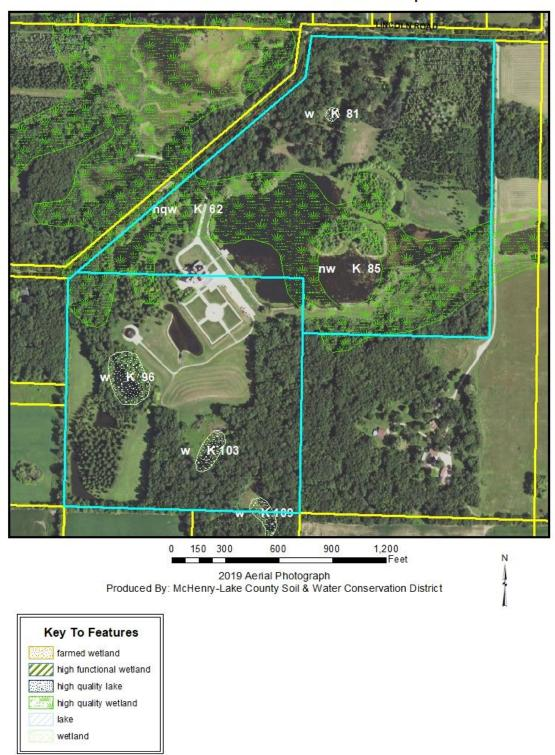
Ryan Bieber

Urban Conservation Specialist

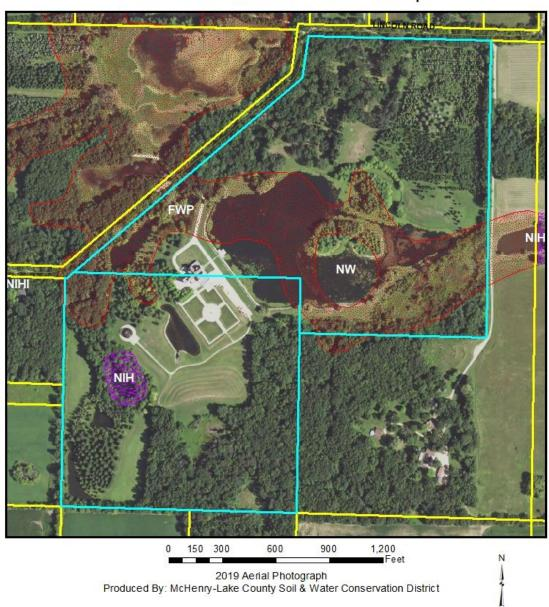
Ryan Bieleer

Kim Charlow, McHenry County Department of Planning and Development, KBScharlow@mchenrycountyil.gov Cc:

ADID Wetland Locations Map



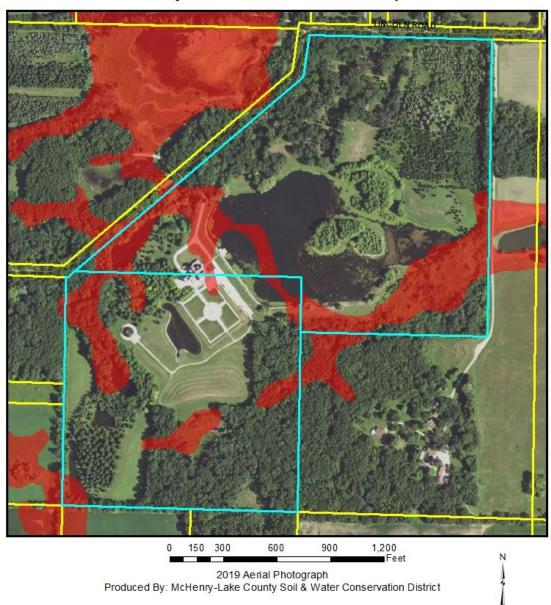
NRCS Wetland Locations Map



Key To Features

Farmed Wetland
Farmed Wetland Pasture
Non-inventoried Hydric Soil
Non-inventoried Soil With Hydric Inclusions
Prior Converted
Wetland

Hydric Soil Locations Map





FEMA Floodplain Locations Map

